THE FALLS OF AUTRY MILL LAKE SHORE AREA BUFFER VARIANCE PLANS

24 HR CONTACT

JOHN HUNT 404.456.2291

OWNER / DEVELOPER

THE FALLS OF AUTRY MILL HOA 9825 AUTRY FALLS DRIVE JOHNS CREEK, GA 30022

LANDSCAPE ARCHITECT

CHRIS SEARS SEARS SMITH & ASSOCIATES, INC. 1165 HEMBREE RD., SUITE #240 ROSWELL, GA 30076 770.452.1169



SHEET INDEX:

SHEET TITLE SHEET # COVER COVER SHEET

L-1	EXISTING SITE PLAN

- L-2 EXISTING CONDITIONS IMAGE BOARD
- DEMO AND EROSION CONTROL PLAN ENLARGEMENT L-3
- L-4 **GRADING AND HARDSCAPE PLAN**
- HARDSCAPE DETAILS L-5
- OVERALL LANDSCAPE PLAN AND PLANTING DATA L-6

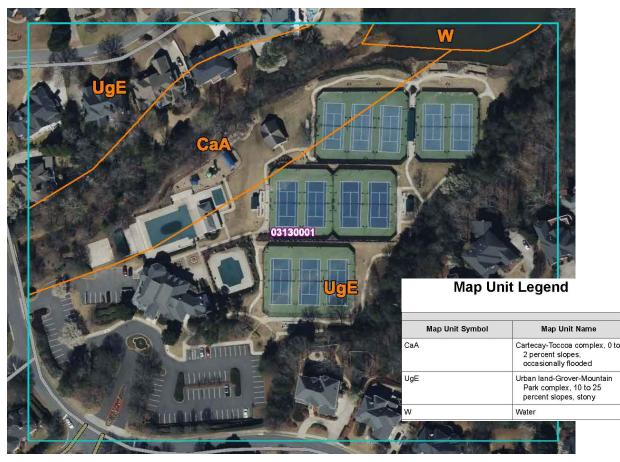
SITE DATA: ADDRESS: 9825 AUTRY FALLS DR., JOHNS CREEK, GA 30022 PARCEL ID #: 11 031001010133 LAND LOT & DISTRICT: 11-0101 ZONING: R-4A SINGLE FAMILY DWELLING DISTRICT CONDITIONAL CASE #: 1990Z-0112

National Flood Hazard Layer FIRMette

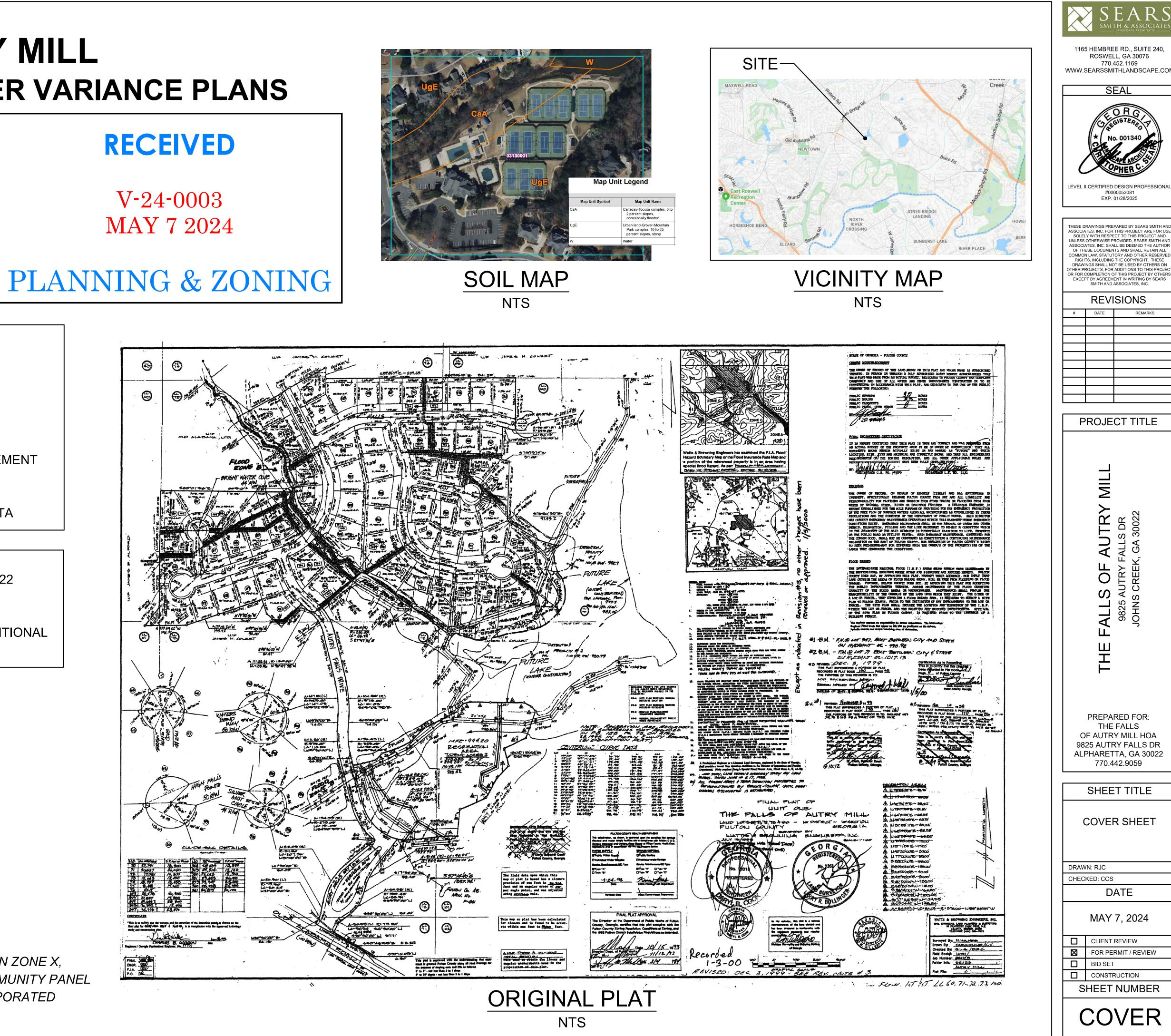


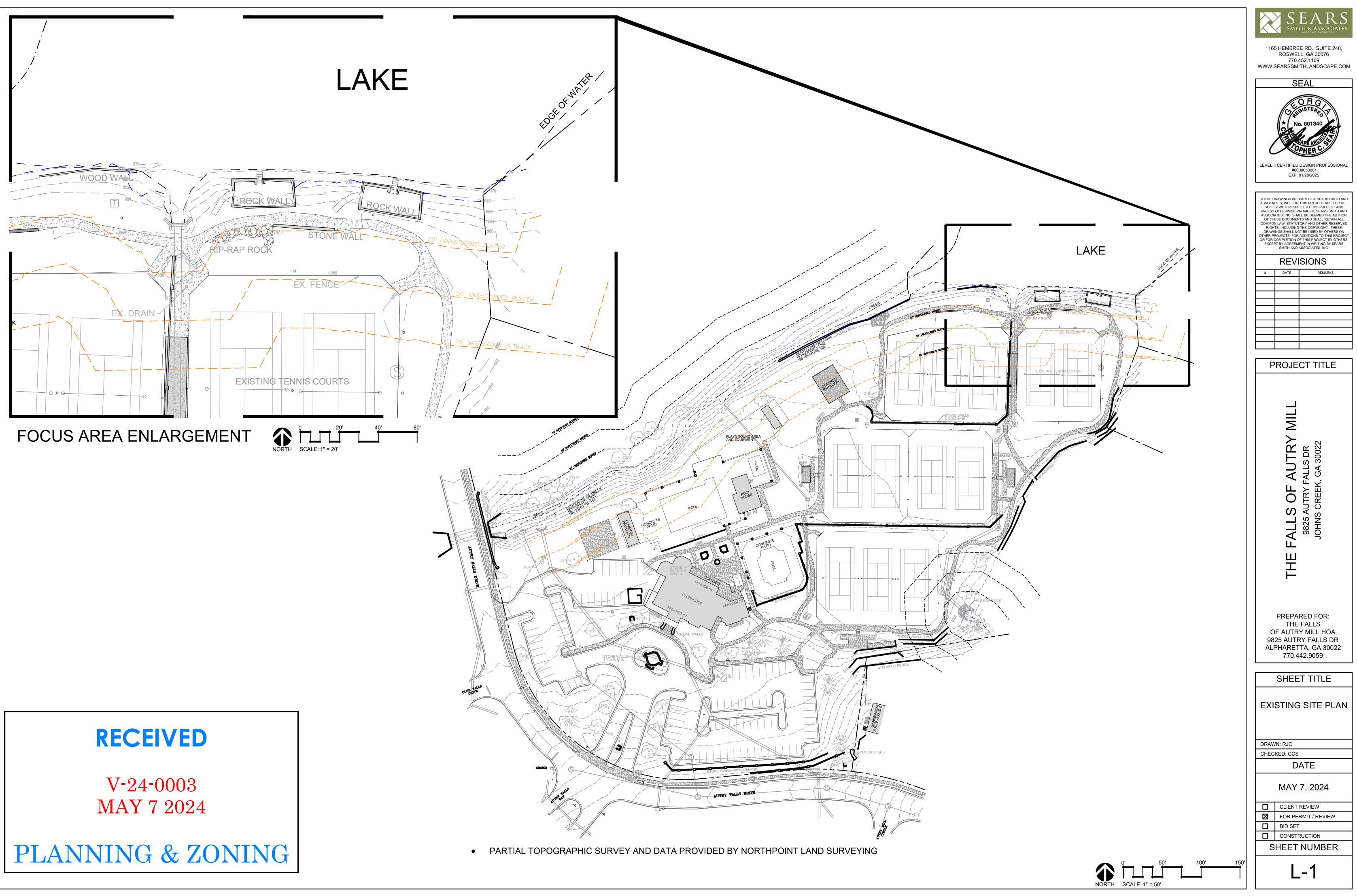
SITE IS NOT LOCATED IN THE 100 YEAR FLOOD PLAIN AND IS IN ZONE X, AREA OF MINIMAL FLOOD HAZARD AS DEFINED BY FIRM COMMUNITY PANEL NUMBER 14121C0097F FOR FULTON COUNTY, GA AND INCORPORATED AREAS DATED SEPTEMBER 18, 2013.

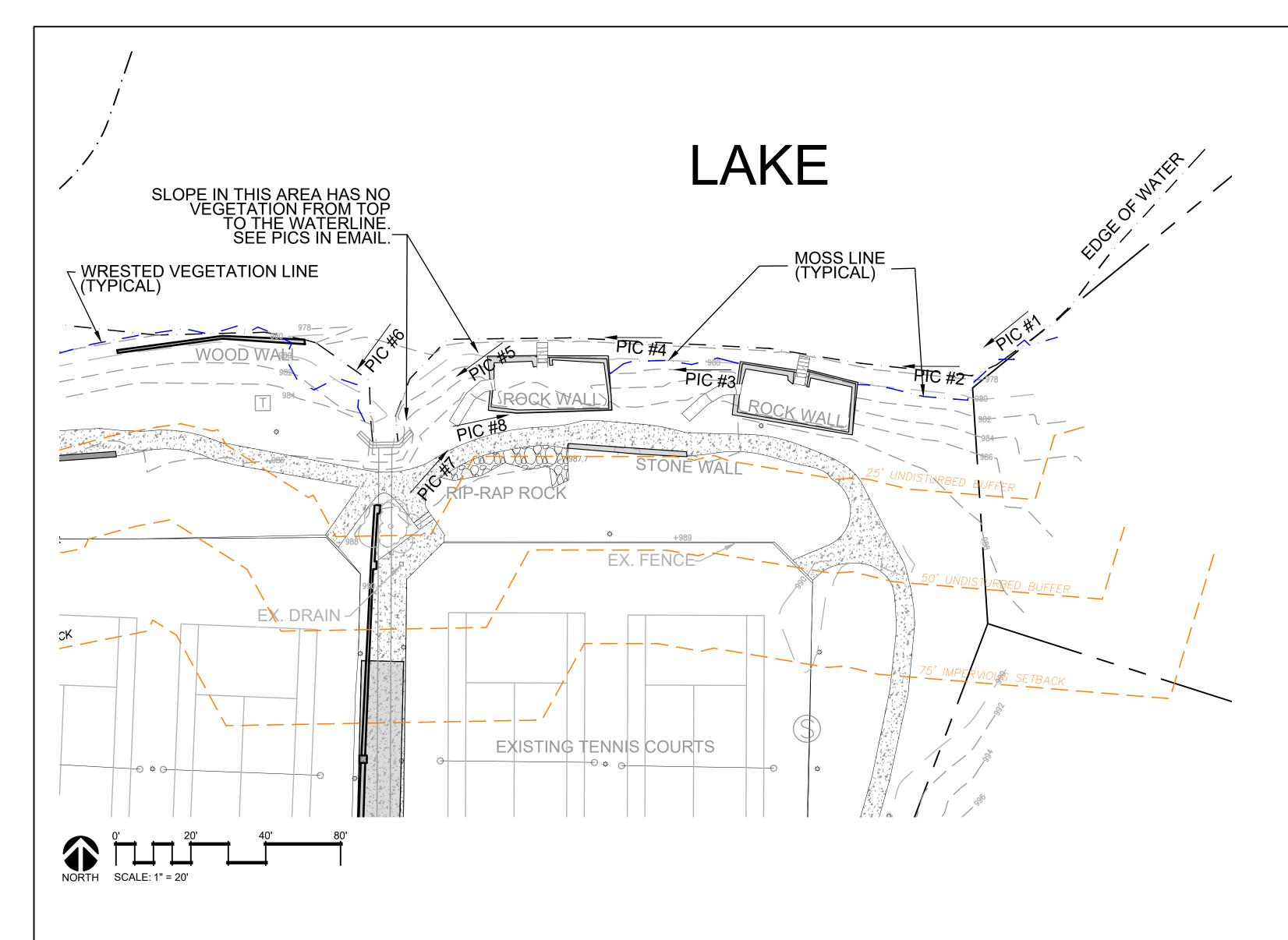
V-24-0003




NTS









PICTURE 1 (TAKEN BY NORTHPOINT FEB., 2024)




PICTURE 2 (TAKEN BY NORTHPOINT FEB., 2024)



PICTURE 4 (TAKEN BY NORTHPOINT FEB., 2024)



PICTURE 5 (TAKEN BY NORTHPOINT FEB., 2024)



PICTURE 3 (TAKEN BY NORTHPOINT FEB., 2024)



PICTURE 6 (TAKEN BY NORTHPOINT FEB., 2024)



PICTURE 7 (TAKEN BY SS&A JAN., 2024)



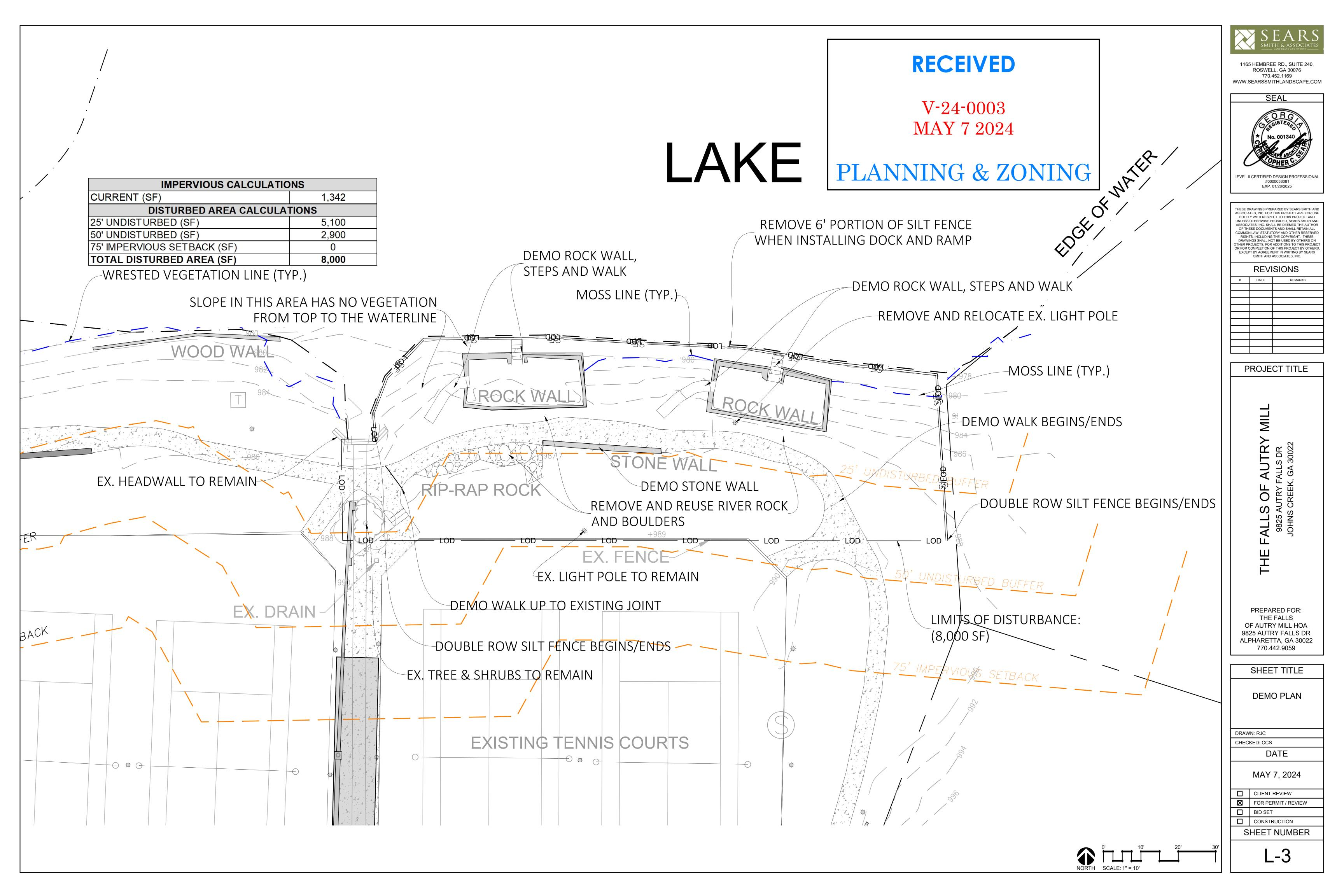
PICTURE 8 (TAKEN BY SS&A JAN., 2024)

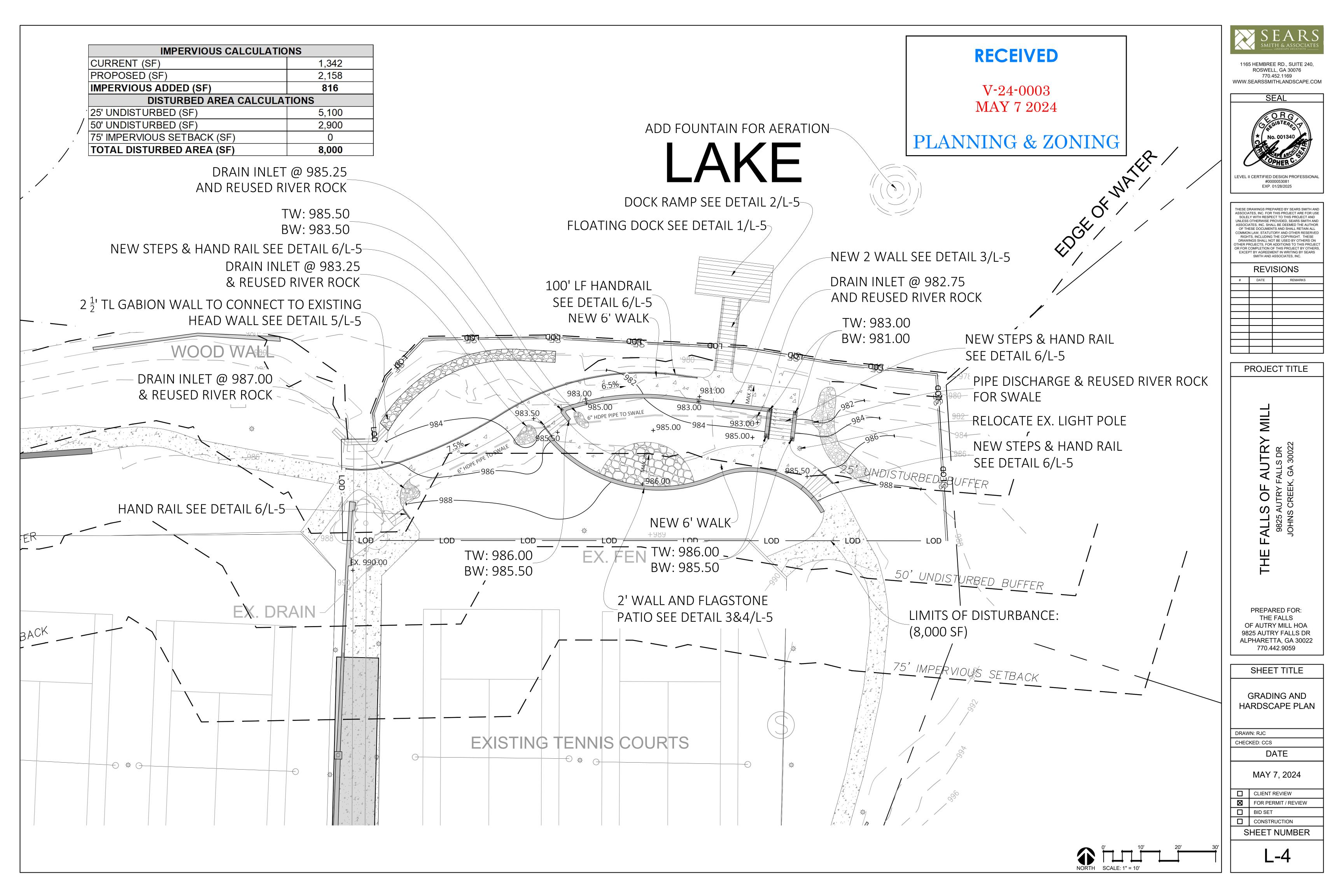
RECEIVED

V-24-0003 MAY 7 2024

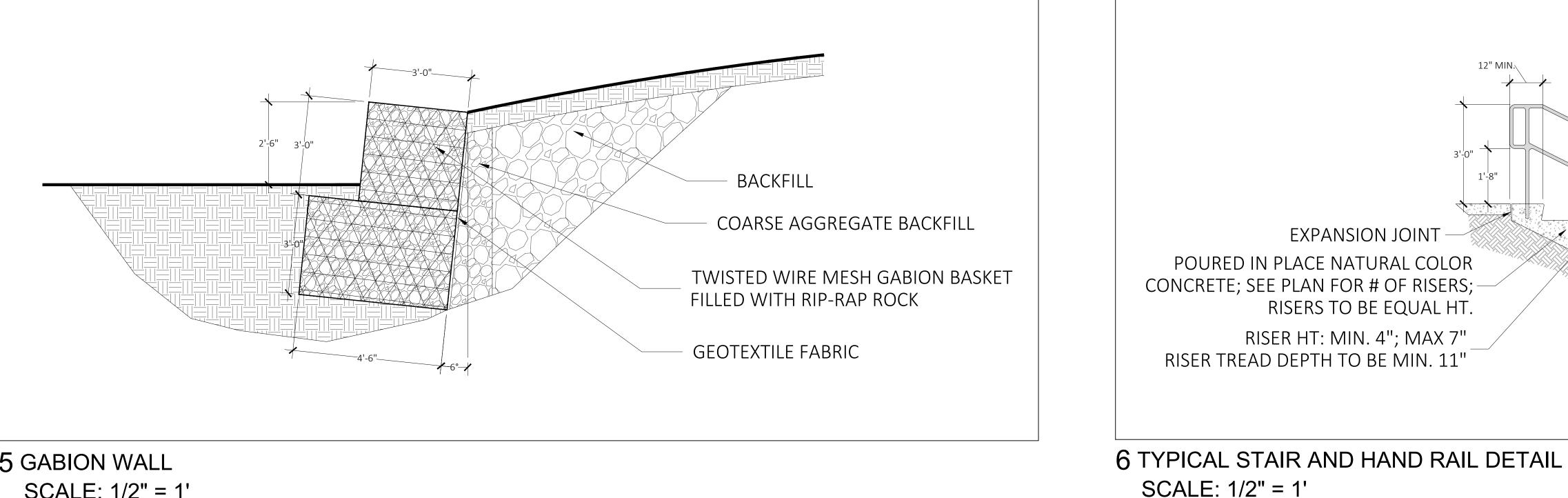
PLANNING & ZONING

SEARS SMITH & ASSOCIATES					
1165 HEMBREE RD., SUITE 240, ROSWELL, GA 30076 770.452.1169 WWW.SEARSSMITHLANDSCAPE.COM					
SEAL]				
CHE ORG					
* No. 001340					
LEVEL II CERTIFIED DESIGN PROFESSIONAL					
#0000053081 EXP. 01/28/2025]				
THESE DRAWINGS PREPARED BY SEARS SMITH AND ASSOCIATES, INC. FOR THIS PROJECT ARE FOR USE SOLELY WITH RESPECT TO THIS PROJECT AND UNLESS OTHERWISE PROVIDED, SEARS SMITH AND ASSOCIATES, INC. SHALL BE DEEMED THE AUTHOR OF THESE DOCUMENTS AND SHALL RETAIN ALL COMMON LAW, STATUTORY AND OTHER RESERVED RIGHTS, INCLUDING THE COPYRIGHT. THESE DRAWINGS SHALL NOT BE USED BY OTHERS ON OTHER PROJECTS, FOR ADDITIONS TO THIS PROJECT OR FOR COMPLETION OF THIS PROJECT BY OTHERS, EXCEPT BY AGREEMENT IN WRITING BY SEARS SMITH AND ASSOCIATES, INC.					
REVISIONS # DATE REMARKS					
PROJECT TITLE]				
THE FALLS OF AUTRY M 9825 AUTRY FALLS DR JOHNS CREEK, GA 30022					
PREPARED FOR: THE FALLS OF AUTRY MILL HOA 9825 AUTRY FALLS DR ALPHARETTA, GA 30022 770.442.9059					
SHEET TITLE					
EXISTING CONDITIONS IMAGE BOARD					
DRAWN: RJC CHECKED: CCS DATE					
MAY 7, 2024					
FOR PERMIT / REVIEW BID SET					
CONSTRUCTION SHEET NUMBER					
L-2					





5 GABION WALL SCALE: 1/2" = 1'



1 FLOATING DOCK

GatorDock | GatorBridge™

Max Pile Spacing¹

Structural Material

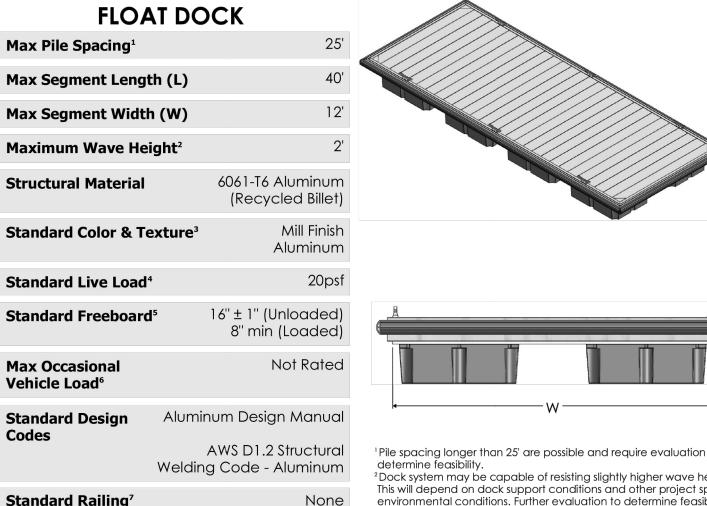
Standard Live Load^₄

Max Occasional

POLY-TUB

GatorAccess

Vehicle Load ⁶			
Standard Design	Aluminum Design Manual	k₩₩	
Codes	AWS D1.2 Structural Welding Code - Aluminum	¹ Pile spacing longer than 25' are possible and require evaluation to determine feasibility. ² Dock system may be capable of resisting slightly higher wave heights.	S
Standard Railing' None		This will depend on dock support conditions and other project specific environmental conditions. Further evaluation to determine feasibility is required for wave heights larger than 2'.	
Standard Decking ⁸	9" Aluminum Deck Planks with Ribbed Surface	 ³ Premium color & texture options are available. ⁴ Under certain circumstances, dock system can be designed to support project specific live loads greater than 20psf. Further evaluation would be required. 	O
Standard Cleats ^a 12" Aluminum		⁵ Standard freeboard based on 20psf live load. Dock system can be designed to meet project specific freeboard requirements, if needed. ⁶ Flotation and framing can be designed to support light-duty vehicles,	
Bumper Type ¹⁰	"P" or "D"	if needed. 12" aluminum or premium deck planks would be required. ⁷ Combination rail, ADA fishing rail, 2-line rail, 3-line rail, curb, and	
Pile Guide LocationInternal or External		custom rail options are available. [®] Premium decking options are available. [®] Standard cleats are capable of withstanding a mooring line load of	
Other Standard Doo Pier Styles	ck & Full-Float Pontoon Float Fixed Pier	1500 lbs in any direction. Other cleat options are available. ¹⁰ "D" bumper is suggested for heavier duty applications. "D" bumper shown here.	
Tot			
Gator Dock & Marine, LLC and M Visit cmilc.com/legal for more in Cmilc.com 1-800-256-8 © Copyright 2023 - CMI	Aantle Industries, LLC are wholly owned su formation on referenced trademarks and p 8857	bsidiaries of CMI Limited Co. Natents owned by CMI Limited Co.	Gato Visit CM © Cop
	OR TO PROVIDE ALTERNATE FOR LANE ACTURER'S SPECIFICATIONS.	DSCAPE ARCHITECT APPROVAL.	<u>NO</u> 1. 2.



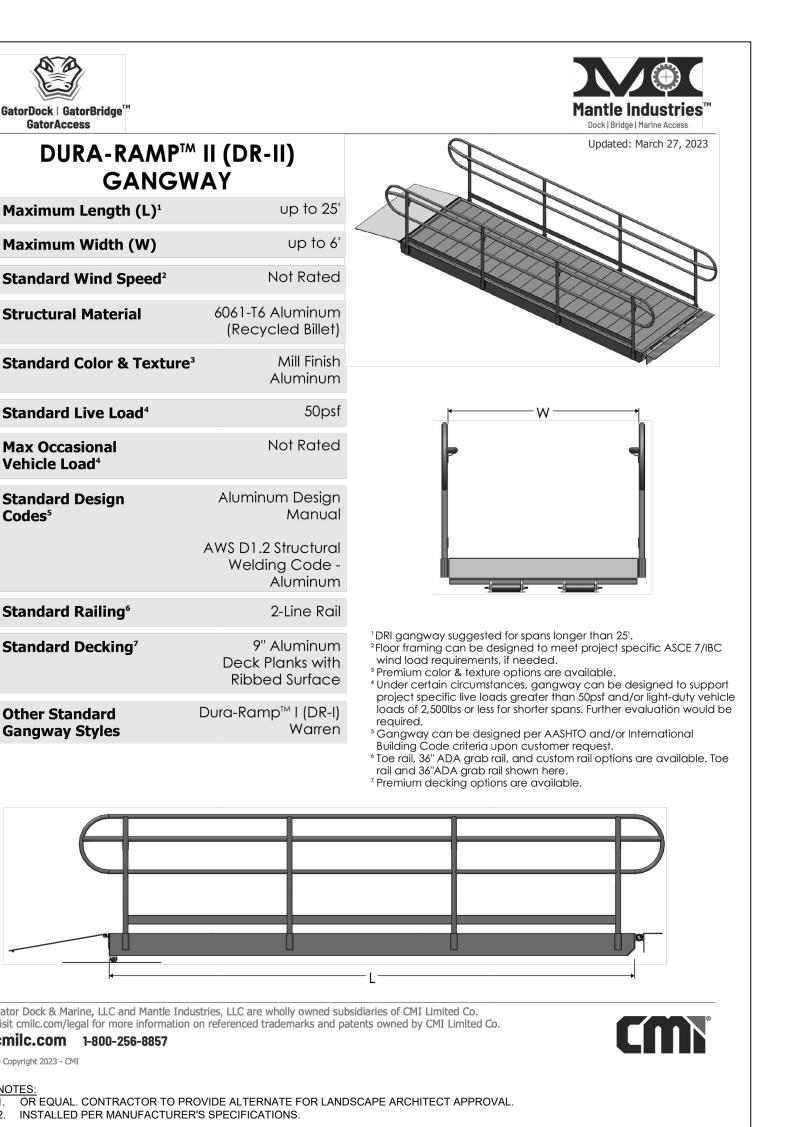
Mantle Industries

Dock | Bridge | Marine Access

Updated: March 27, 2023

GatorDock | GatorBridge™ GatorAccess DURA-RAMP[™] II (DR-II) GANGWAY Maximum Length (L)¹ Maximum Width (W) Standard Wind Speed² **Structural Material** Standard Color & Texture³ Standard Live Load⁴ Max Occasional Vehicle Load^₄ Standard Design **Codes**⁵ tandard Railing⁶ Standard Decking⁷ ther Standard angway Styles nilc.com 1-800-256-8857 opyright 2023 - CMI

2 DOCK RAMP





3 DRYSTACK STONE VENEER REFERENCE IMAGE

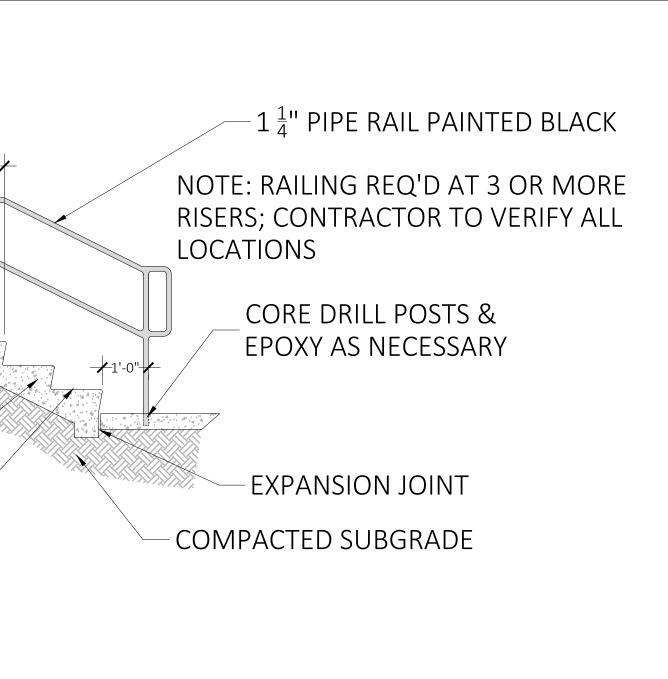


RECEIVED

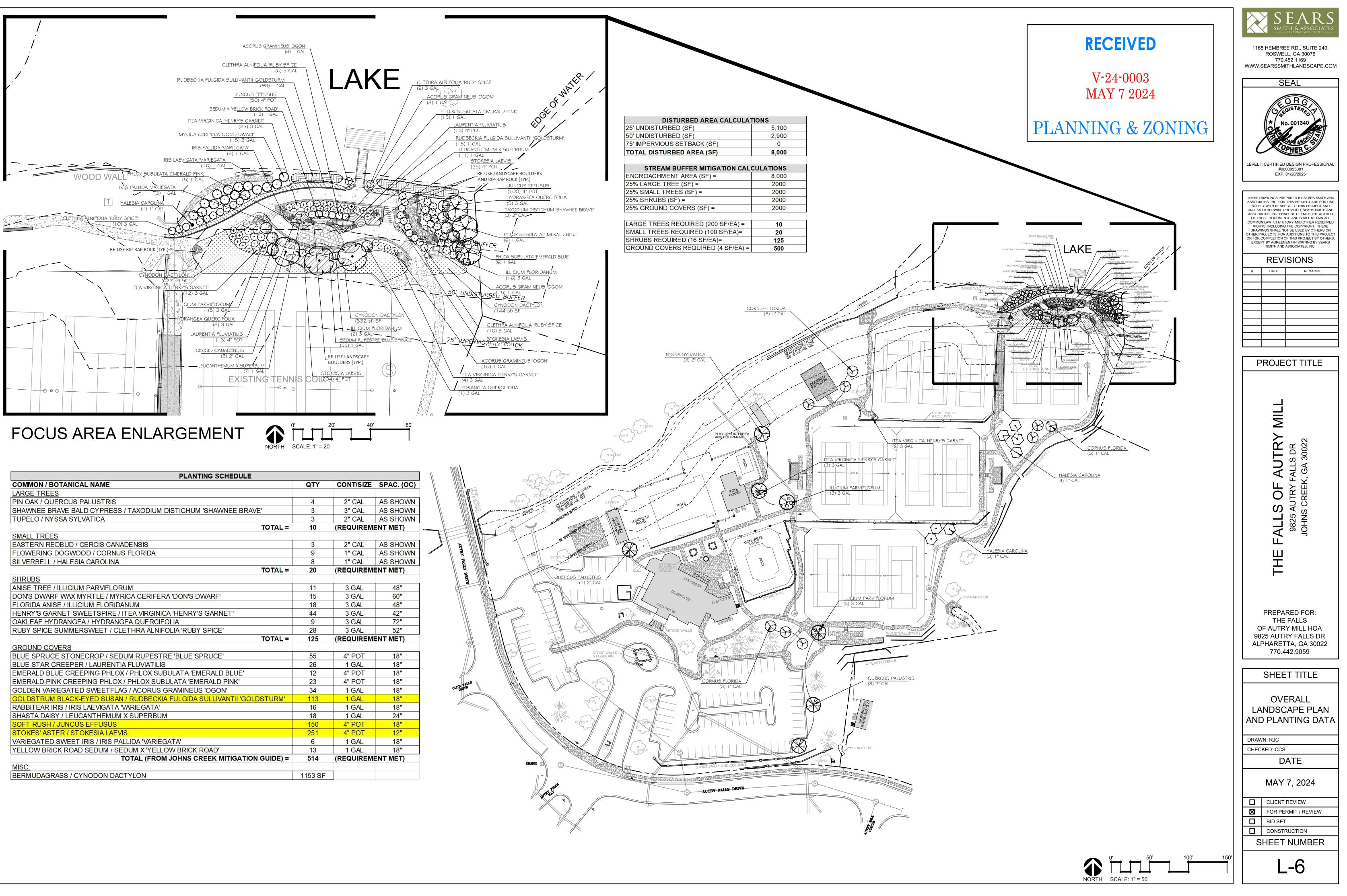
V-24-0003 MAY 7 2024

PLANNING & ZONING

4 CRAB ORCHARD BROWN FLAGSTONE PATIO REFERENCE IMAGE







PLANTING SCHEDULE						
COMMON / BOTANICAL NAME	QTY	CONT/SIZE	SPAC. (OC)			
LARGE TREES						
PIN OAK / QUERCUS PALUSTRIS	4	2" CAL	AS SHOWN			
SHAWNEE BRAVE BALD CYPRESS / TAXODIUM DISTICHUM 'SHAWNEE BRAVE'	3	3" CAL	AS SHOWN			
TUPELO / NYSSA SYLVATICA	3	2" CAL	AS SHOWN			
TOTAL =	10	(REQUIREMENT MET)				
SMALL TREES						
EASTERN REDBUD / CERCIS CANADENSIS	3	2" CAL	AS SHOWN			
FLOWERING DOGWOOD / CORNUS FLORIDA	9	1" CAL	AS SHOWN			
SILVERBELL / HALESIA CAROLINA	8	1" CAL	AS SHOWN			
TOTAL =	20	(REQUIREM	ENT MET)			
SHRUBS						
ANISE TREE / ILLICIUM PARVIFLORUM	11	3 GAL	48"			
DON'S DWARF WAX MYRTLE / MYRICA CERIFERA 'DON'S DWARF'	15	3 GAL	<mark>60"</mark>			
FLORIDA ANISE / ILLICIUM FLORIDANUM	18	3 GAL	48"			
HENRY'S GARNET SWEETSPIRE / ITEA VIRGINICA 'HENRY'S GARNET'	44	3 GAL	42"			
OAKLEAF HYDRANGEA / HYDRANGEA QUERCIFOLIA	9	3 GAL	72"			
RUBY SPICE SUMMERSWEET / CLETHRA ALNIFOLIA 'RUBY SPICE'	28	3 GAL	<mark>52"</mark>			
TOTAL =	125	(REQUIREMENT MET)				
GROUND COVERS						
BLUE SPRUCE STONECROP / SEDUM RUPESTRE 'BLUE SPRUCE'	55	4" POT	18"			
BLUE STAR CREEPER / LAURENTIA FLUVIATILIS	26	1 GAL	18"			
EMERALD BLUE CREEPING PHLOX / PHLOX SUBULATA 'EMERALD BLUE'	12	4" POT	18"			
EMERALD PINK CREEPING PHLOX / PHLOX SUBULATA 'EMERALD PINK'	23	4" POT	18"			
GOLDEN VARIEGATED SWEETFLAG / ACORUS GRAMINEUS 'OGON'	34	1 GAL	18"			
GOLDSTRUM BLACK-EYED SUSAN / RUDBECKIA FULGIDA SULLIVANTII 'GOLDSTURM'	113	1 GAL	18"			
RABBITEAR IRIS / IRIS LAEVIGATA 'VARIEGATA'	16	1 GAL	18"			
SHASTA DAISY / LEUCANTHEMUM X SUPERBUM	18	1 GAL	24"			
SOFT RUSH / JUNCUS EFFUSUS	150	4" POT	18"			
STOKES' ASTER / STOKESIA LAEVIS	251	4" POT	12"			
VARIEGATED SWEET IRIS / IRIS PALLIDA 'VARIEGATA'	6	1 GAL	18"			
YELLOW BRICK ROAD SEDUM / SEDUM X 'YELLOW BRICK ROAD'	13	1 GAL	18"			
TOTAL (FROM JOHNS CREEK MITIGATION GUIDE) =	514	(REQUIREM	ENT MET)			
MISC.						
BERMUDAGRASS / CYNODON DACTYLON	1153 SF					

